### Brief Recap of Past 45 Days

- Flood potential in District --- 25 days
- Serious flash flood threats --- 13 days
- Flash flood warnings issued --- 3 days (July 8, 10 & 13)

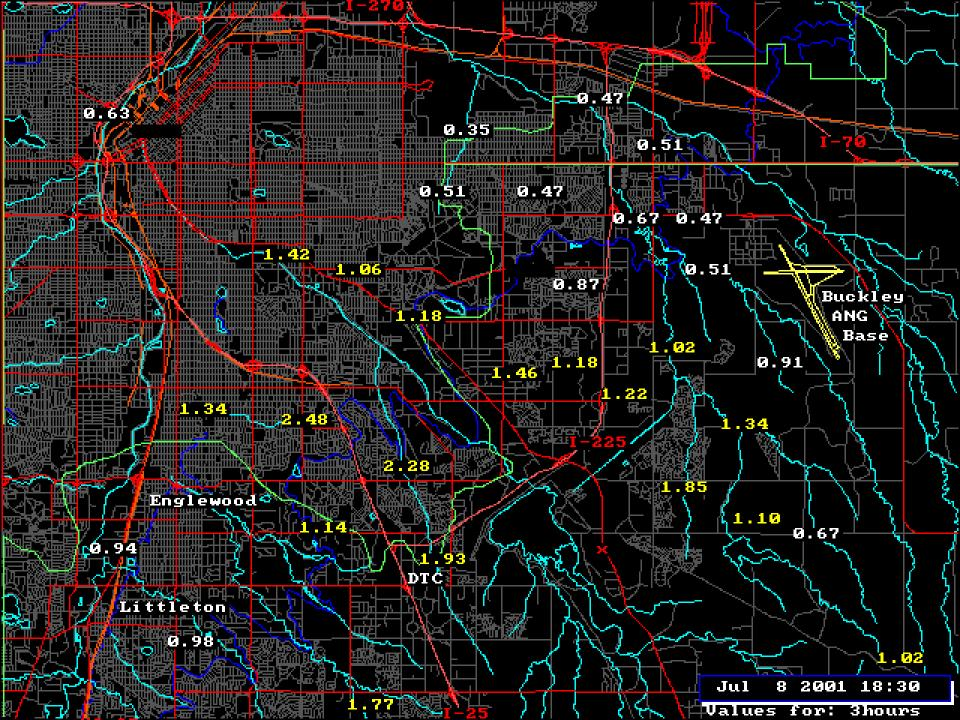
July 31 was the 25th anniversary of the Big Thompson Flood

### Focus on Sunday, July 8

- The storm (rainfall & flooding conditions)
- Human impacts
- Performance of drainage and flood control facilities
  - Things that worked well
  - Things that could have worked better

#### The Storm

- Denver was hardest hit
- Streams & drainage systems impacted
  - Goldsmith Gulch
  - Harvard Gulch
  - Cherry Creek
  - I-25 (between Alameda & Evans)



### Human Impacts

- Cherry Creek Arts Festival
- Interstate closed
- Traffic problems at many locations
- Parking lot/cars flooded

#### Performance of Facilities

- Some things that worked well:
  - Goldsmith Gulch at Temple Pond, Rosamond Park, Highline Canal crossing, Bible Park, Iliff detention & improved channels
  - Harvard Gulch improved channels, road crossings, golf course detention & Logan Street outfall structure
  - Cherry Creek

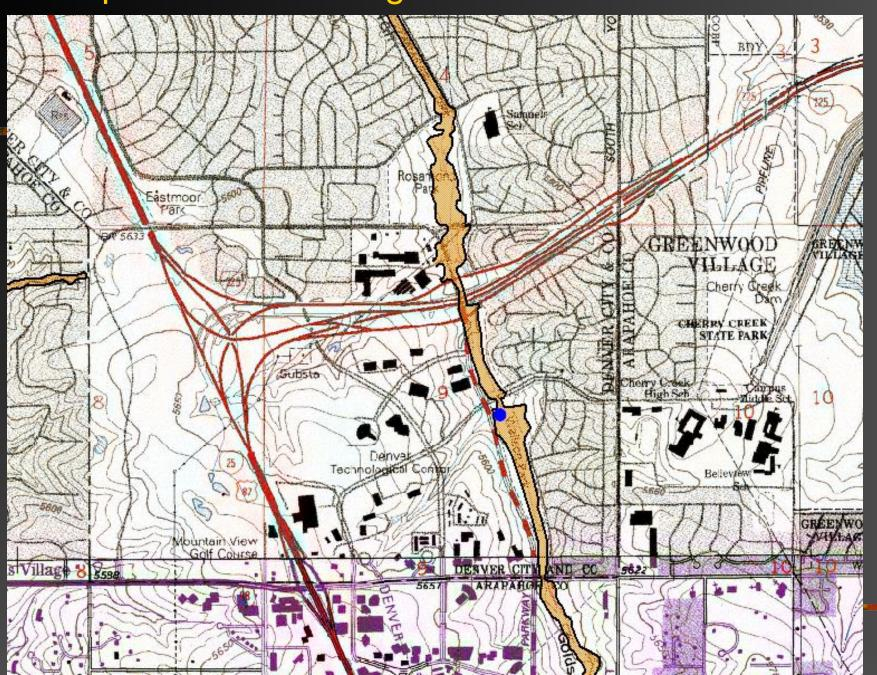
#### Performance of Facilities

- Some things that could have worked better:
  - NWS chose not to issue flash flood watch (flash flood warning was issued during event)
  - Plugged trash rack on Goldsmith Gulch at Iliff--caused flooding of cars in parking lots and on streets (vicinity of Monaco and Evans--apartments, K-mart, Walgreen's affected)
  - I-25 underpasses "Lake Logan" and Evans (T-REX expected to improve conditions)

#### Goldsmith Gulch

July 8, 2001 Flood Event

#### Temple Pond at George Wallace Park in the DTC



# George Wallace Park at DTC a.k.a. Temple Pond



# ALERT Rain/Stage Gage at Temple Pond

Pointing at July 8, 2001 high water mark



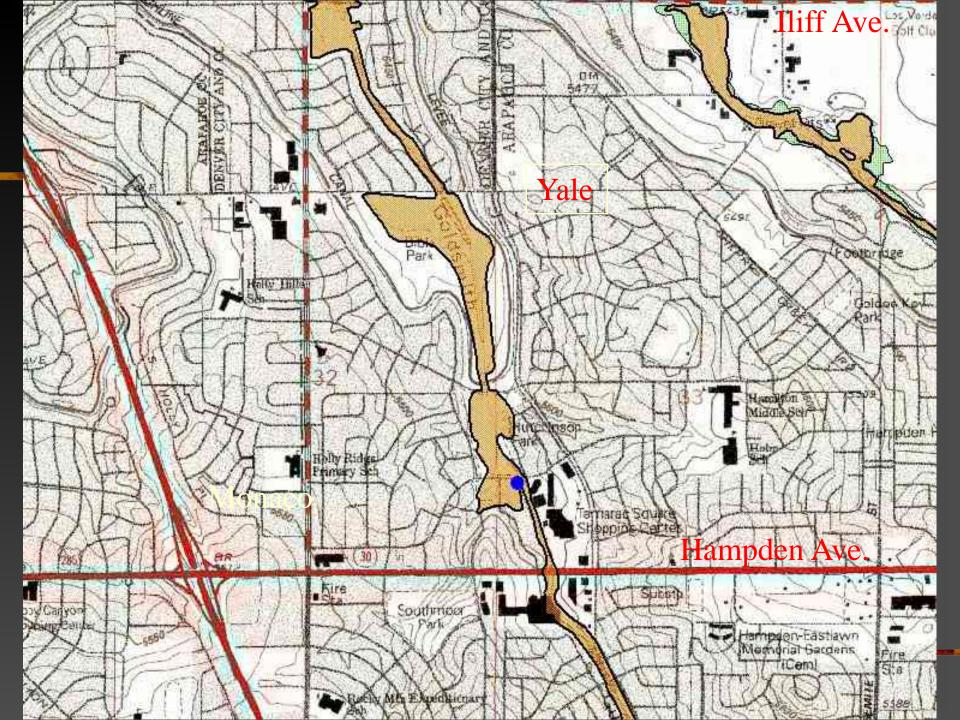


# Goldsmith Gulch at Rosamond Park & downstream along Tamarac






The day after...

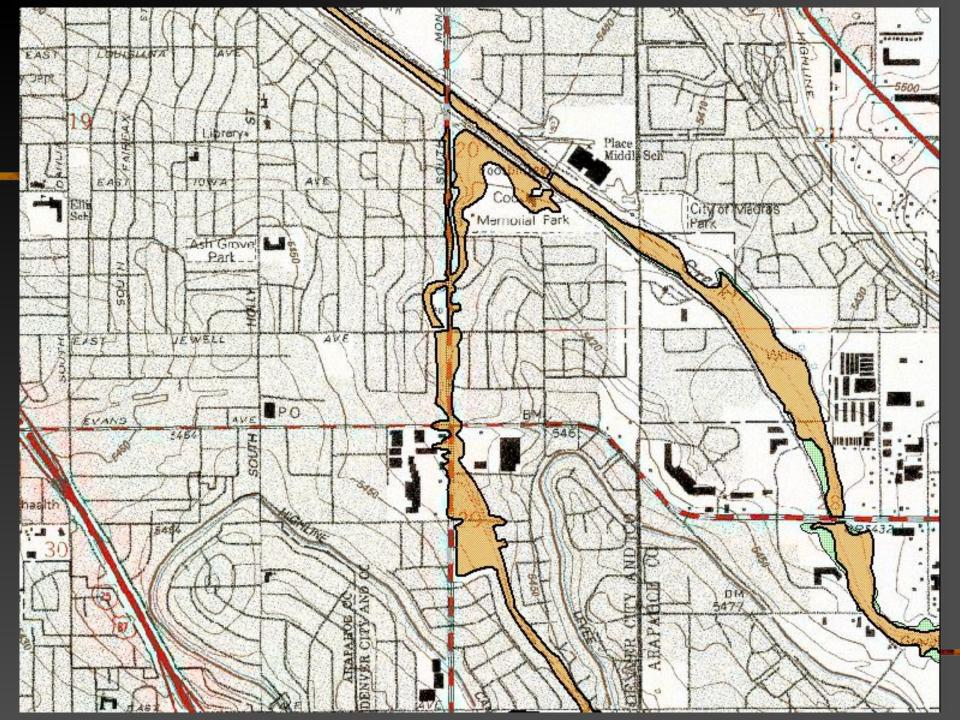


#### Goldsmith Gulch culvert inlet at Tiffany Plaza



#### Goldsmith Gulch at Eastman Avenue





# Iliff Detention Basin—offline storage facility (Monaco Street is left of photo)




#### **Iliff Detention Basin**



Photo taken July 9...the next day Pumping in progress

#### Goldsmith Gulch trash rack @ Iliff









# Apartments @ Iliff



#### Flooding near K-Mart at Monaco & Evans



#### Monaco & Evans--Walgreens in background



# Goldsmith Gulch looking upstream from Jewell Avenue (Monaco is on left)



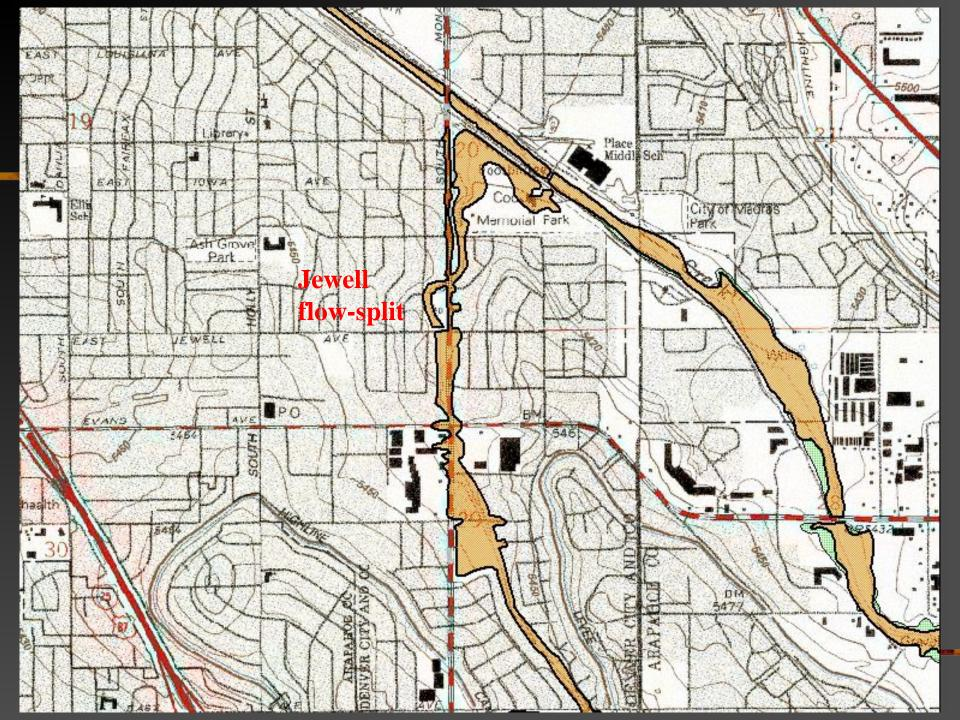
#### Goldsmith at Jewell--the next day



#### Goldsmith flow-splitter at Jewell



No damage to tennis club downstream.



# Looking upstream from Mexico



## Looking upstream from Mexico



# Goldsmith Gulch at Cook Park



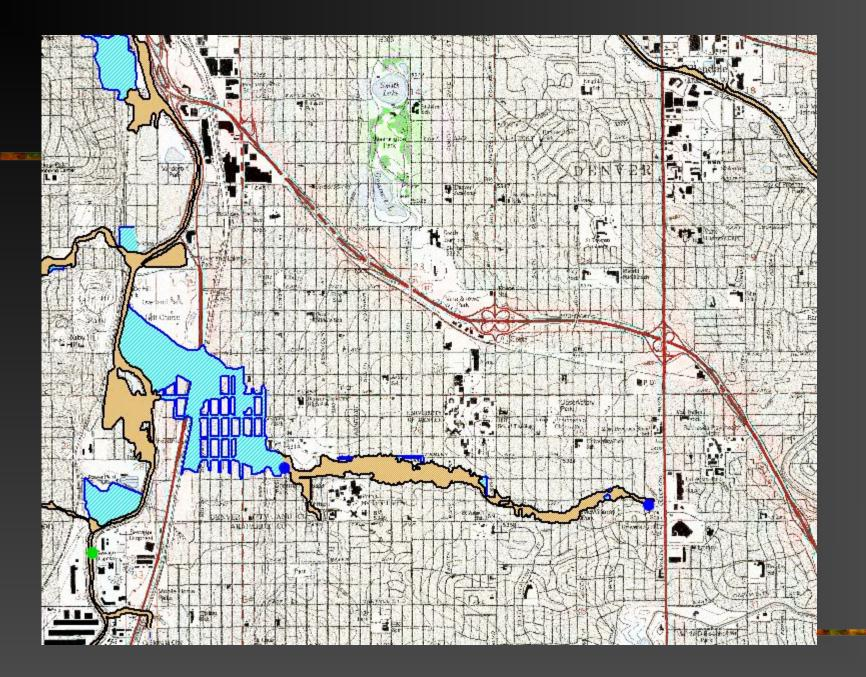
#### Goldsmith Gulch at Cook Park




The next day...

#### Harvard Gulch

July 8, 2001 Flood Event



# Harvard Gulch at Jackson Street downstream of Colorado Blvd.



#### Harvard Gulch at University



#### Harvard Gulch upstream of Downing



# Harvard Gulch at side channel detention spillway near Hole #4 green—Harvard Gulch Park G.C.



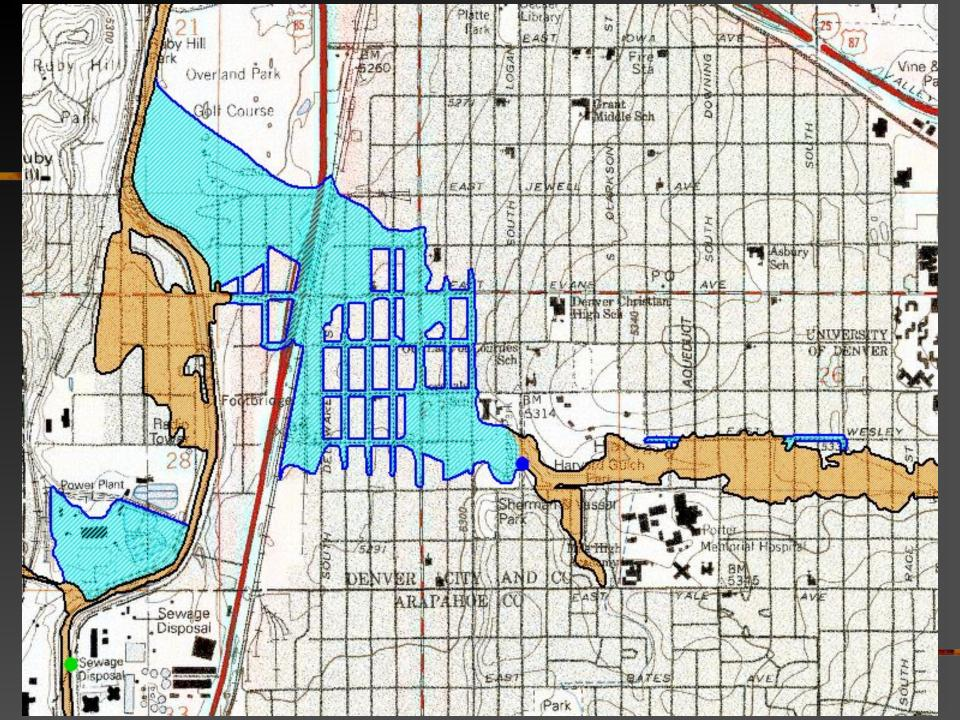
## Harvard Gulch at Logan St.





# Harvard Gulch at Logan Street a.k.a. Harvard Gulch Park





#### Cherry Creek

July 8, 2001 Flood Event

#### Cherry Creek upstream of Champa



### I-25 'The Valley Highway'

July 8, 2001 Flooding

#### Veterans Park near I-25 and University



Stormwater detention for I-25 drainage system...photo taken July 8

## 'Lake Logan' (I-25 underpass)



### Recreation at 'Lake Logan'

