Flood Warning Program Notes

By Kevin G. Stewart, P.E., Manager Information Services and Flood Warning Program

Introduction

The 2004 flood season brought District residents a welcome change to the drought conditions that have plagued western states over the past few years. Mountain communities in Boulder, Jefferson and Douglas Counties also experienced reprieve from the all-too-familiar high fire danger. The spring runoff was relatively uneventful posing minimal flood threats to the Colorado Front Range. April and May passed with only two days threatening heavy rain and neither of those days produced anything significant in the District. This quiet start to the flood season changed abruptly on June 8 when an intense storm with copious amounts of rain and hail pelted parts of Jefferson County, Lakewood, Golden and Wheat Ridge. By the end of the June many Jefferson County residents probably wondered when summer would begin. June 8 was the first of five days in which flash flood warnings were issued for the District. Seven other days warranted flash flood watches, making 2004 one of the most active flood seasons in the 26-year history of the District's flash flood prediction program. Fortunately, no lives were lost and the flooding that did occur was localized with total damages not reaching disaster proportions. The more notable events are described later in this article.

Public Information Projects

Three flood protection handbooks completed in prior years are available online and in hard copy. They contain helpful advice on what individuals can do before, during and after a flood to protect themselves and their property. These booklets were prepared specifically for residents of Arvada, Boulder County and Denver. Jefferson County is taking similar steps to inform its citizens about local flood hazards. This handbook will be available next spring. This past year the District and Jefferson County cooperated in developing three public service announcements designed for use by local cable and TV stations. The PSAs focus on flood dangers in urban areas and along mountain streams, and the increased flood risk caused by wildland fires. These videos can be viewed from the District's website. In 2003 the City of Boulder and the District began developing a flood safety information website which is targeted for public use in 2005. Jefferson County is partnering with the District, the Colorado Water Conservation Board and the Colorado Office of Emergency Management to expand the website design to address Jefferson County flood hazards. The multimedia website will feature flood videos, testimonials, descriptions of past floods, aerial photographs and flood inundation maps. A media kit will also be available for release to local newspapers and TV stations to assist them with providing useful public information after a flood.

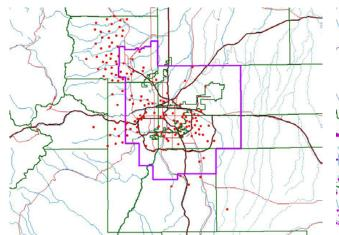
EMWIN-Denver Coming Soon

EMWIN is a National Weather Service satellite downlink/rebroadcast system that stands for Emergency Managers Weather Information Network. It allows communities to develop their own unique applications including civil emergency messaging. This low-cost system will be ready for testing in early 2005 and was made possible by a coalition of local governments partnering with the District, NWS, Xcel Energy and others. The District provided the initial start-up funds of \$15,000. Local emergency managers, under the leadership of Jim Lancy from Arvada, secured an additional \$34,000 from a DHS grant to acquire 31 EMWIN receivers, antennas and software. Jefferson County administered the DHS funds and provided warehouse space of equipment storage. Xcel Energy approved use of their Cherokee Power Plant for the initial rebroadcast station and also donated \$9,400 to cover the installation costs. David Baca with Xcel deserves much credit and thanks for the progress made to date. The satellite downlink and relay station will be located at the Adams County facilities near I-76 and East 72nd Avenue. Denver plans to assist with acquiring the necessary downlink computers and the NWS will host the public website. Additional

partners are being sought to help with recurring communication costs. Skywarn Systems, Inc. of Fort Worth, Texas is the project consultant. The project information website can be found at <u>www.udfcd.org/emwin</u>.

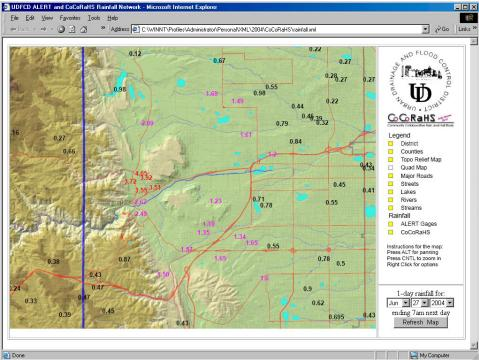
CoCoRaHS Update

The District has been a CoCoRaHS sponsor since 2002. CoCoRaHS stands for "Community Collaborative Rain and Hail Study" and was started by the Colorado Climate Center at Colorado State University following the 1997 Fort Collins flood. Nolan Doesken heads this nationally recognized program that now includes cooperative observers from neighboring states of Kansas and Wyoming. Nebraska operates a similar program known as NeRAIN. Over the past 3 years the network in the District's area of interest has grown to over 800 observers. With all of this great data readily available from the Internet, the District has developed data integration tools that combine ALERT and CoCoRaHS data in a GIS-like browser display. This new procedure can be downloaded from our ALERT website by connecting to the "XML Demo Page." Anyone interested in measuring rain, hail and snow can easily sign-up as a CoCoRaHS volunteer by visiting www.cocorahs.org.



ALERT Rain Gage Network

ALERT & CoCoRaHS Rain Gage Network

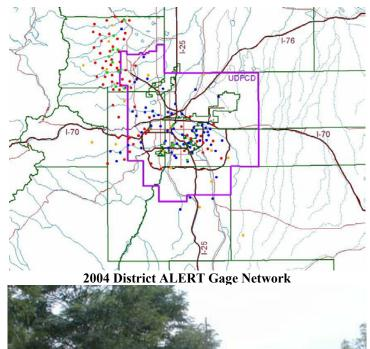


Combined ALERT/CoCoRaHS rain map showing Golden and the surrounding area

ALERT System News

The District's ALERT flood detection network continues to grow, providing critical early flood detection and decision support for local emergency management and response agencies. The gaging network includes 168 stations that use low-power VHF radios to relay data from 152 tipping bucket rain gages and 82 stream/reservoir water level sensors. Sixteen stations are equipped with weather instruments that measure wind speed/direction, air temperature, relative humidity and barometric pressure. Some mountain weather stations provide data (fuel moisture/temperature) for fire weather purposes. ALERT weather stations have also been used to monitor solar radiation and soil moisture

Eight new stations were added to the ALERT network in 2004. Rain gages were installed at Aurora Fire Station 12, West Metro Fire Station 13 at Ken Caryl Ranch, and on Shop Creek in Aurora. Boulder County installed two new rain gages (Porphory Mountain and Fairview Peak) in the Overland Fire burn area near Jamestown. Combination rain/stream gages were installed on Goldsmith Gulch in Denver, on Murphy Creek in Aurora, and at the Flying J detention basin in Aurora. New stream gages will soon be operating on Lakewood Gulch in Denver and Sand Creek in Aurora, and the weather station previously





New ALERT rain/stage gage at lliff Pond side channel detention basin on Goldsmith Gulch in Denver

located at the Urban Farm at Stapleton should have a new home by spring. OneRain Incorporated of Longmont provided the 2004 ALERT maintenance services for the 13th consecutive year.

The ALERT website <u>alert.udfcd.org</u> has become the preferred way to access the real-time weather and flood data. Dial-up modems are still available but seldom used, and only a handful of users maintain this capability. This speaks highly for the dependability of Internet communications, but it does create a critical point of failure for some users. The District recognizes this potential and continues to emphasize the importance of redundant communication paths. The District also persists at modernizing the ALERT system by implementing faster and alternate Internet connections, updating display features, designing improved metadata interfaces, utilizing push technologies (FTP and email), and developing better data integration techniques. One major improvement this year was the addition of a backup webserver that became operational in June. Access to this system is restricted to weather forecasters, local governments and emergency response agencies. The usage statistics for 2004 show why the second server was so needed, with the public website receiving 2.29 million hits and 1.05 million individual data requests over the past 12 months. These figures do not include the text products that are disseminated to the NWS every 5 minutes or the alarms messages that are automatically sent by via email.

Meteorological Support

The District's 26-year-old flash flood prediction program (a.k.a. F2P2) provides forecast and notification services directly to District local governments from April 15 through September 15 each year. HDR Engineering Hydro-Meteorological Services of Denver provided the operational forecasts during 2004. Bill Badini was HDR's project manager and lead meteorologist. John Henz provided the overall training and support for HDR meteorologists. This was the fourth consecutive year for HDR as the District's meteorological services provider.

2004 District Floods

The 2004 flood season could be judged as below average in terms of the number of threat days (31 vs. 35 average). However, the amount of rainfall that occurred in certain parts of the District like Jefferson County approached record levels and the number of serious threat days was twice the average. Flash flood watches were in effect for three days in June (28,29,30), three days in July (15,16,22) and two days in August (5,18). Flash flood warnings were issues for five days (June 8&27, July 23, August 4&18).

Days with Flood Potential			
April		0	
May	10,18	2	
June	8-9,15,17,19,26-30	10	
July	14-17,19-20,22-23,27-28	10	
August	4-5,9-11,18-19,30	8	
September	4	1	

As mentioned at the beginning of this article, this was an impressive rain year compared to the past few drought years. One indication of this is the number of alarms generated by the ALERT system. The automated alarm notification software developed in 2003 had it first real workout this year with 18 days producing 127 rainfall alarms from 61 stations. Two alarms were caused by rainfall amounts that exceeded 3 inches within a 2-hour time period (Denver West in Lakewood on 6/8 and Denver Zoo on 8/18). One-inch per hour rate alarms occurred 53 times and the other 72 alarms were caused by intense downpours of 1/2-inch in 10 minutes. This may be a record number of rainfall alarms for the ALERT system, although those statistics are not readily available. With regard to stream gages, new record levels were set for six stations as noted in the peak flow table.

According to HDR's annual report, 19 of the 31 message days realized their forecast potential. Damaging floods occurred in Jefferson County on June 8 and June 27, in Thornton on July 23, and in Denver on August 18/19. The June 27 storms arguably caused the most damaging floods of the year-affecting homes in Golden along Arapahoe Gulch and at the Meadow Ranch subdivision in unincorporated Jefferson County along Massey Draw south of the Ken Caryl Avenue/C-470 intersection. The following briefly describes these and other notable events:

Tuesday, June 8

An early morning cold front set the stage for 2004's first outbreak of flood producing storms in the District. Messages issued at 4:30PM were forecasting 1.5"/30min rainfall rates. Around 8PM storms began developing along the urban foothills of Jefferson County and at 8:36PM the first ALERT rainfall alarm of the year was triggered by a gage on South Table Mountain. Over the next two hours Golden, Lakewood, Wheat Ridge and nearby areas were pounded by heavy rain and hail. The Colorado Mills shopping mall was hit especially hard with the ALERT gage there measuring over 3 inches in 90 minutes. Homes were flooded and streets were closed in the vicinity of W. 32nd Ave. and I-70 where an



Hail in the Lena Gulch area

unconfirmed precipitation measurement of 5" was reported. A Golden firefighter stated that flood fighting

at the intersection of 20th Street and Washington was like working a swift water rescue. Hail depths up to 18 inches were reported in some areas and motorists in Lakewood were rescued from cars. Lena Gulch flooding set new records at all 3 stream gages, which have been operating since 1984. It is interesting to note that this event occurred exactly 17 years to the day (6/8/87) from the previous Lena Gulch record flood. In Boulder County less intense rainfall caused mud and rock slides in the Heil Valley Ranch open space park near Jamestown, a result of burn area runoff from the 2003 Overland Fire. Large hail and street flooding returned to the metro area the following day. Flood and hail damage for the week was estimated at \$100 million.

Sunday, June 27

Hail was not a problem this afternoon but the rains were. The Jamestown area in Boulder County was hit a second time by mud and rockslides. More serious flooding occurred in Jefferson County in northern Golden and along Massey Draw at the Meadow Ranch subdivision at Deer Creek Golf Course. The News 4 helicopter provided outstanding video coverage of the Massey Draw flood at its peak. Leonard Rice Engineers completed a post-flood survey for the District to document flooding limits, estimate the flood magnitude and provide a better understanding of why damages were so extensive. According to Jefferson County building officials at least 15 homes were damaged in this area. This was surprising given the fact that the developer had gotten FEMA to revise the floodplain map, effectively removing the developed parcels from the floodplain. Consequently, few residents in this area were covered by flood insurance.



Ken Caryl Avenue at the Hogback near C-470

The worst flooding in Golden occurred along a small drainage known as Arapahoe Gulch, which runs along the west side of Washington Street. Affected residents there may have a similar predicament with regard to flood insurance since the hazard area associated with Arapahoe Gulch is not shown on the Flood Insurance Rate Map. One home in this area just upstream of Colorado Highway 58 was almost totally submerged by floodwaters and caught fire during the flood. Fortunately the structure was found unoccupied by Golden firefighters during underwater rescue operations. The storm that caused this flooding produced between 3.5 and 4 inches of rain over the watershed as confirmed by five independent CoCoRaHS observers.



Meadow Ranch at Deer Creek Golf Course



High water mark on home in Golden

With only a few rain measurements available from the Massey Draw area, plans are underway to reconstruct the storm rainfall for the entire drainage basin using radar precipitation estimating techniques.

The largest point measurement of 2.96" was taken in the upper basin west of C-470 by a CoCoRaHS observer. The West Metro Fire Station 13 ALERT gage reported only 2.05" but had a 2-day Saturday/Sunday total of 3.58", which likely aggravated Sunday's flood. The peak discharge through the golf course was estimated at 900 to 1,000 cfs, approximately a 10-year event. Messages issued at 12:30PM predicted storms capable of producing up to 2 inches of rain in 30-45 minutes. Sugglish movement of these storms caused 3" to 4" over a 90 to 120 minute period. Flash flood warnings were issued by the NWS around 4PM.

Friday, July 23

ALERT rain and stream gages were given a workout this day with 23 rainfall rate alarms occurring between 2PM and 5PM, and 9 stream gages recording annual peaks. The new Murphy Creek Golf Course rain/stream gage in Aurora measured 2.36" and a flow depth of 3.4 feet. Further downstream, news reports showed roadways being overtopped along Sand Creek and Coal Creek. The Niver Creek detention basin at W. 88th Ave. and I-25 in Thornton filled to a depth of 21.3 feet, which was only 0.3 feet below its 6/3/89 high water record. This flood control structure clearly prevented damages, as did a number of other smaller detention facilities in the northern metro area. The highest rainfall amounts occurred in NE Jefferson, Broomfield and western Adams County affecting Commerce City, Northglenn, Thornton and Westminster. Some rain totals exceeding 3 inches. Early threat notifications were issued by HDR at 11:45AM, well before the 2:06PM rainfall alarm at Niver Detention. The NWS issued a flash flood warning for western Adams County at 3PM.

Wednesday, August 4

Heavy rains this day hit in Douglas and Elbert Counties with the Haskins Gulch and Elbert ALERT gages measuring 1.26" and 1.97" respectively. These rain amounts were not overly impressive, but the stream level on Cherry Creek at Castle Oaks Road rose a remarkable 5.3 feet between 8:30 and 9:30PM, setting a new record. Early notifications concerning the potential were made at 3:40PM and the NWS issued a flash flood warning for Douglas County around 5PM.

Wednesday, August 18

Impressive rainfall fell over much of the District this day, bringing closure to the big storms of 2004. The entire District was covered by a minimum of one inch of rain. The Denver Zoo received 5 inches while a number of other locations reported over 3 inches. The ALERT system generated 23 rainfall alarms equaling the July 23 count. Maximum water levels for the year were recorded for 21 stations. The Englewood Dam gage set a new 18-year record stage of 23.2 feet. Flooding was reported at many locations with the more notable flows occurring along Cherry Creek, Sand Creek and the South Platte River. An old sheet pile drop structure failed on Sand Creek just downstream of the Quebec Street crossing causing much concern. Subsequent channel degradation threatening the bridge forced CDOT and Denver officials to pursue a quick remedy. Message 2 (flash flood watch) was issued by HDR valid for the entire District from noon to 6AM Thursday. Heavy rainfall started in western Boulder County before 2PM and moved into Jefferson County around 3PM. At 3:30PM the first flash flood warning was issued for Jefferson County. Later warnings were issued for Aurora, Denver, Arapahoe County and Douglas County. Flooding continued into the early morning hours the next day.

The five events described above are the days that flash flood warnings were issued for the District. Heavy rainfall and minor flooding occurred on the following 16 additional days: June 9,26,29; July 14-17,19,22,27,28; August 5,6,10,30; and September 4. More information about these and other interesting weather days can be found by visiting the ALERT website <u>alert.udfcd.org</u>. Annual reports by HDR Engineering and OneRain are also available.

2004 Peak Flows

Date/ Time	Location	Peak in cfs Depth in ft.
June 8 20:44	Lena Gulch at U.S. 6	* 520 1.2
June 8 21:18	Lena Gulch at Nolte Pond	* 860 5.2
June 8 21:43	Ralston Creek at Carr Street	980 Depth 3.4
June 8 22:29	Maple Grove Reservoir on Lena Gulch	* 190 8.2
June 27 17:53	Van Bibber Creek at Sports Complex	380 3.3
June 27 19:32	Bear Creek at Lowell Blvd.	1,140 5.5 GH
July 23 14:48	Westerly Creek at Montview Blvd.	520 4.9
July 23 15:01	Sable Ditch at 18 th Ave.	210 2.7
July 23 16:09	No Name Creek at Quincy Ave.	* 620 7.1
July 23 17:19	East Toll Gate Creek at Buckley	1,200 3.1
July 23 17:25	Granby Ditch at 6 th Ave.	39 6.6
July 23 18:00	Confluence Pond on West Toll Gate Creek	* 1,080 3.7
July 23 18:35	Niver Creek Detention at 88 th Ave.	78 21.3
July 23 19:00	Little Dry Creek at 64 th Ave.	TBA 2.1
July 23 20:12	Murphy Creek Golf Course	* N.A. 3.4
Aug 4 21:22	Cherry Creek at Castle Oaks Road	* N.A. 5.3
Aug 18 17:05	Harvard Gulch at Jackson Street	520 3.8
Aug 18 19:53	Goldsmith Gulch at Eastman Ave.	280 2.6
Aug 18 20:03	Goldsmith Gulch at DTC/Temple Pond	440 6.9
Aug 18 20:12	Horseshoe Park Drop on West Toll Gate Creek	1,400 2.6
Aug 18 20:13	Haskins Gulch Confluence on East Plum Creek	<mark>TBA</mark> 4.6 GH
Aug 18 21:11	Holly Dam on Little Dry Creek	130 18.0

Aug 18 21:15	Utah Park on Westerly Creek	167 7.4
Aug 18 21:23	Havana Park Detention	420 7.8
Aug 18 21:39	Cherry Creek at Champa Street	2,560 6.0
Aug 18 21:57	Powers Park on Slaughterhouse Gulch	TBA 6.5
Aug 18 22:02	Cherry Creek at Steele Street	1,630 3.1
Aug 18 22:02	South Platte River at 19th Street	7,020 8.92 GH
Aug 18 23:35	Sand Creek at Mouth	3,930 7.82 GH
Aug 19 00:15	South Platte River at Union Ave.	1,190 13.46 GH
Aug 19 00:16	South Platte River at Dartmouth Ave.	1,930 3.93 GH
Aug 19 00:19	South Platter River at 3 rd Ave.	1,910 3.37 GH
Aug 19 01:29	Flying J Detention Pond	N.A. 4.3
Aug 19 02:20	Expo Park on Westerly Creek	50 18.2
Aug 19 02:25	South Platte River at Henderson	9,050 9.96 GH
Aug 19 02:32	Englewood Dam on Willow Creek	* 170 23.2
Aug 19 02:45	Kelly Road Dam on Westerly Creek	77 9.6

* New Record GH = Gage Height